

International Journal Of

## Recent Scientific Research

ISSN: 0976-3031 Volume: 7(3) March -2016

AUTOMATIC VEHICLE ACCIDENT DETECTION SYSTEM USING GPS AND ZIGBEE

Yuvaraj G., Srinivasan M and Vivek V



THE OFFICIAL PUBLICATION OF INTERNATIONAL JOURNAL OF RECENT SCIENTIFIC RESEARCH (IJRSR) http://www.recentscientific.com/ recentscientific@gmail.com



## Available Online at http://www.recentscientific.com

International Journal of Recent Scientific Research

International Journal of Recent Scientific Research Vol. 7, Issue, 3, pp. 9378-9382, March, 2016

## RESEARCH ARTICLE

# AUTOMATIC VEHICLE ACCIDENT DETECTION SYSTEM USING GPS AND ZIGBEE

Yuvaraj G<sup>1</sup>., Srinivasan M<sup>2</sup> and Vivek V<sup>3</sup>

Department of ECE, Vel Tech Engineering College, Chennai, India

#### ARTICLE INFO

#### Article History:

Received 06<sup>th</sup> December, 2015 Received in revised form 14<sup>th</sup> January, 2016 Accepted 23<sup>rd</sup> February, 2016 Published online 28<sup>th</sup> March, 2016

## Keywords:

ZigBee, GPS, Vibration sensor, PIC Microcontroller

#### **ABSTRACT**

In modern world technology has changed the human lives more comfortably. The advent of technology has also leads to upturn in traffic vulnerabilities and the road accidents takes place often but still very less accident makers are identified. In majority of the cases the vehicle which made accident will easily escape and it is difficult to keep in track of these vehicles and the victims who bruised in the accident were depends only on the mercy of others to rush them to hospital which might causes certain delay to rescue. Our project will provide an optimum solution to these drawbacks. When the accident was stuck between two vehicles in aparticular location, the vibration sensor which is attached with the vehicles will detect the signals and sends it to PIC microcontroller. Microcontroller sends the alert message simultaneously to the police control room and ambulance support server via zigbee communication where zigbee module is placed to all the mobile towers. We are added up another Proof to identify the reason of the Accident through the driver's profile using magnetic striped license. Using our tracking system we can keep track of the vehicle by periodically using GPS. So after receiving the alert, the police can easily track the accident makers and the victims can be saved instantly.

Copyright © Yuvaraj G., Srinivasan M and Vivek V., 2016, this is an open-access article distributed under the terms of the Creative Commons Attribution License, which permits unrestricted use, distribution and reproduction in any medium, provided the original work is properly cited.

## INTRODUCTION

The high demand of automobiles has also increased the traffic hazards and the road accidents. Life of the people is under high risk. That is mainly due to the lack of best emergency facilities available in our country. An automatic alarm device for vehicle accidents is introduced in this paper. This design is a system which can detect accidents in significantly less time and sends the basic information to first aid center within a few seconds covering geographical coordinates, the time and angle in which a vehicle accident had occurred.

This alert message is sent to the rescue team in a short time, which will help in saving the valuable lives. A Switch is also provided in order to terminate the sending of a message in rare case where there is no casualty, this can save the precious time of the medical rescue team. When the accident occurs the alert message is sent automatically to the rescue team and to the police station. The message is sent through the zigbee module and the location of the accident is detected with the help of the GPS module. This application provides the optimum solution to poor emergency facilities provided to the roads accidents in the most feasible way.

## Literature survey

At present criteria we cannot detect the accident has occurred and hence no information related to it, leading to the death of an individual. Depending only on camera/video footage, we can track the vehicle which made accident. But this system is not efficient to find out the vehicle especially in night time. One of the drawbacks of this system is that cameras are placed in limited areas only. There no existing system is available to track the vehicle, which made accident using the regular monitoring system. By this project implementation we can detect the position of the vehicle where the accident has occurred so that we can provide the first aid as early as possible. This project introduced a new concept of magnetic striped license similar to ATM card. It is used access the vehicle by swiping the card in the device. When the accident occurred, information of the driver can be stored in the microcontroller by using embedded c language and passed via zigbee communication to the server. Therefore the police can easily detect the misbehaviour drivers.

#### **System Implementation**

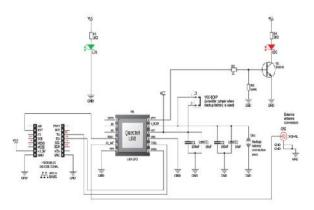
The prototype model of an automatic vehicle accident detection system using Zigbeeand GPS module will be made in the following steps:

<sup>\*</sup>Corresponding author: Yuvaraj G

- Complete layout of the whole set up will be drawn in form of a block diagram.
- A Vibration sensor will first sense the occurrence of an accident and give its output to the microcontroller.
- The GPS detects the latitudinal and longitudinal position of a vehicle.
- The latitudes and longitudes position of the vehicle is sent as alert via Zigbee.
- The Vehicle driver's details is pre-saved in the EEPROM using magnetic striped license.
- Whenever an accident has occurred, the exact position is detected and a alert message has been sent to the ambulance and police control server via zigbee communication.

#### GPS module

The GPS is used in vehicles for both tracking and navigation. Tracking systems enable a base station to keep track of the vehicles without the intervention of the driver where, as navigation system helps the driver to reach the destination. Whether the navigation system or tracking system, the architecture is more or less similar. When an accident is occurred in any place the GPS system tracks the position of the vehicle and information to the police and ambulance support via zigbee.



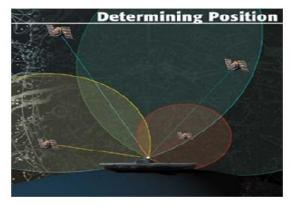
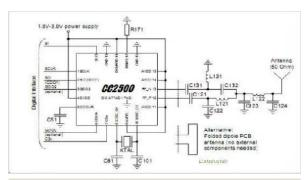


Fig. 1 GPS

#### Zigbee

Zigbee is a wireless technology developed as an open global standard to address the unique needs of low-cost, low-power wireless M2M networks. The protocol was designed to provide an easy-to-use wireless data solution characterized by secure,

reliable wireless network architectures. When the vibration sensor detects the signal, it activates the GPS which detects the exact accident location and the vehicle details are passed to the server via Zigbee.



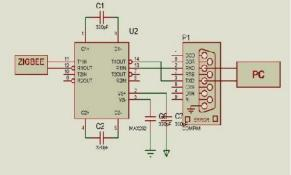


Fig. 2 Zigbee

## Proposed system

In this project we proposed the design, development and deployment of GPS (Global Positioning System) & ZIGBEE based Vehicle Tracking and Alert System which allows traffic police control station to track vehicles which made accident, in real-time and provides an alert system. Nowadays all the new vehicle consist of vibrating sensor and GPS system. The main objective of this project is to detect the vehicle accident and transmit the location of the accident with the information of victim and type of accident to the medical help centre and police control room. So medical help centre and police control room will get the exact location by the geographical coordinates transmitted via message with the help of map.

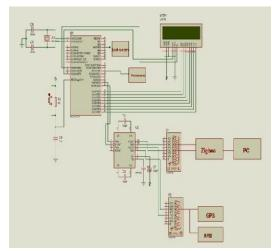


Fig.1 Schematic diagram of the system

#### **Block Diagram**

#### Vehicle section

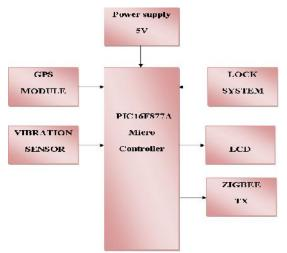


Fig. 3 Vehicle Section module

Whenever a collision is occurred the vibrating sensor ON and it will activate the GPS system. Simultaneously the zigbee module will send message to nearby traffic police control station. The message includes the location, vehicle owner details.

#### Host section

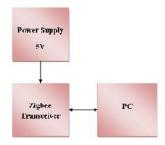


Fig.4 Host System

Using this information the police can trace the vehicle and identify the vehicle which made accident and trace the current location of that vehicle using GS. This system is a low cost and efficient tracking system. These details will help to find the person who made a accident.

#### Software Design

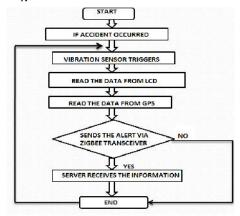


Fig.5 Flow chart of system

#### Software & Hardware Description

## MPLAB IDE Software

MPLAB Integrated Development Environment (IDE) is a FREE, integrated toolset for the development of embedded applications employing Microchip's PIC® and dsPIC® microcontrollers. MPLAB IDE runs as a 32-bit application on MS Windows®, is easy to use and includes a host of free software components for fast application development and super-charged debugging.

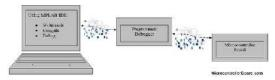
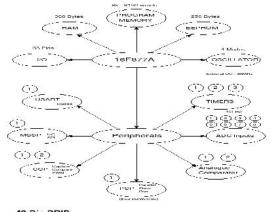


Fig. 6 MPLAB IDE Software

#### PIC

This system is a low cost and efficient tracking system. These details will help to find the person who made a accident. It is a High performance RISC CPU machine with the only 35 simple word instructions. Operating speed: clock input (200MHz), instruction cycle (200nS). Up to 368×8 bit of RAM (data memory), 256×8 of EEPROM (data memory), 8k×14 of flash memory. 2 8 bit timer and one 16 bit timer is available10bit multi-channel A/D converter Synchronous

Serial Port (SSP) with SPI (master code) (master/slave) 100000 times erase/write cycle enhanced memory.1000000 times erase/write cycle data EEPROM memory






Fig.7 PIC16F877A

#### Vibration sensor

A capacitive vibration sensor or an accelerometer is formed from a capacitor one plate of which is a proof mass, with the other plate fixed to a substrate. Vibration sensors are utilized in a number of applications to measure acceleration and/or vibration activity



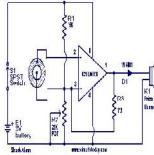


Fig.8 Vibration Sensor

Vibration sensors can be useful for monitoring the condition of rotating machinery, where overheating or excessive vibration could indicate excessive loading, inadequate lubrication or bearing wear.

## **LCD**

LCD (Liquid Crystal Display) Screen is an electronic display module and find a wide range of applications. A 16×2 LCD display is very basic module and is very commonly used in various devices and circuits

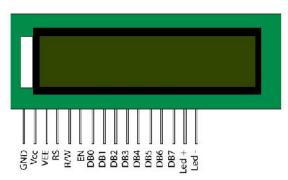


Fig 9 16×2 LCD display

#### Magnetic stripes

A magnetic stripecard is a type of card capable of storing data by modifying the magnetism of tiny iron-based magnetic particles on a band of magnetic material on the card. The magnetic stripe, sometimes called swipe card or magstripe, is read by swiping past a magnetic reading head.

#### MAX 232

The MAX232 is a dual driver/receiver that includes a capacitive voltage generator to supply TIA/EIA-232-F voltage levels from a single 5-V supply. Each receiver converts TIA/EIA-232-F inputs to 5-V TTL/CMOS levels. These receivers have a typical threshold of 1.3V, a typical hysteresis of 0.5 V, and can accept  $\pm 30$ -V inputs. Each driver converts TTL/CMOS input levels into TIA/EIA-232-F levels.

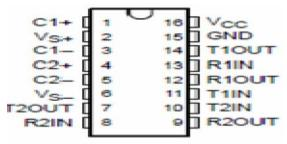


Fig.10 RS232

## Power supply circuit

The hardware of project requires different power supplies 5v. The interfacing devices will get the supply from main microcontroller.

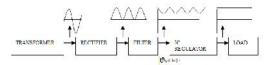


Fig .11 Power supply circuit




Fig. 11 Vehicle ID was displayed in the LCD using RFID reader

#### **Applications**

- Hit and run misbehavior drivers can be easily tracked
- Victims can be saved instantly
- · Recovery of stolen vehicle

#### Advantages

- Sophisticated security
- Easy to operate
- Simple and reliable design



Fig.12 GPS tracks the location and the alert passed to server via zigbee Limitations

Existing systems do not work if the system itself damaged in the vehicle accident. Also this system is not very effective in case of accident of heavy vehicles.

## **CONCLUSION**

Automatic accident detection system using GPS and Zigbee is designed in this paper. When a accident occurs, it is sensed by vibration sensor. The alert including location of the accident obtained using GPS and the driver's detail, is sent via zigbee transceiver to the ambulance and police control server. It can overcome the problems of lack of automated system for accident location detection. Consequently, the time for searching the location is reduced and the person can be treated as soon as possible which will save many lives.

The vehicle driver's information and exact accident location are passed to both the traffic and ambulance control room. Thus the person who makes the accident would be tracked and detected easily by the traffic police. And the life of the victims can be saved by the ambulance service instantly without delay of time.

#### References

- 1. German Castignani and Thierry Dermann, "Driver Behavior Profiling Using Smartphones: A Low- Cost Platform for Driver Monitoring".ITSC 2013.
- Daqing Zhang, Lin Sun and Bin Li, "Understanding Taxi Service Strategies From Taxi GPS traces". IEEE Transactions on intelligent transport systems, Vol.16 No.1, Feb 2015.
- 3. C. Prabha and R. Sunitha," Automatic vehicle accident detection and messaging system using GSM and GPS modem". IJAREEIE 2014.
- 4. S.Iyappan and V. Nandagopal, "Automatic accident detection and ambulance rescue with intelligent traffic light system". IJAREEIE 20 13.
- 5. VarshaGoud and V. Padma ja, "Vehicle accident automatic detection and remote alarm device. IJRES 2012.
- C. Vidyalakshmi and J.R. Balakrishnan, "Automatic Accident Detection via Embedded GSM message interface with Sensor Technology". IJSRP 2012.
- 7. Aboli Ravindra Wakure, Apura Rajendra Patkar and Manisha Vitthal Dagate, "Vehicle Accident Detection and Reporting System Using GPS and GSM".IJERD 2014.
- 8. NiravThakor, TanmayVyas and Divyang Shah, "Automatic Vehicle Accident Detection system based on ARM and GPS". IJRTS 2013.
- 9. S. Sonika and Dr.K. Sathiyakekar, "Intelligent accident identification system using GPS,GS Mmodem". IJARCCE 2014.

\*\*\*\*\*

## How to cite this article:

Yuvaraj G., Srinivasan M and Vivek V.2016, Automatic Vehicle Accident Detection System Using Gps And Zigbee. *Int J Recent Sci Res.* 7(3), pp. 9378-9382.

